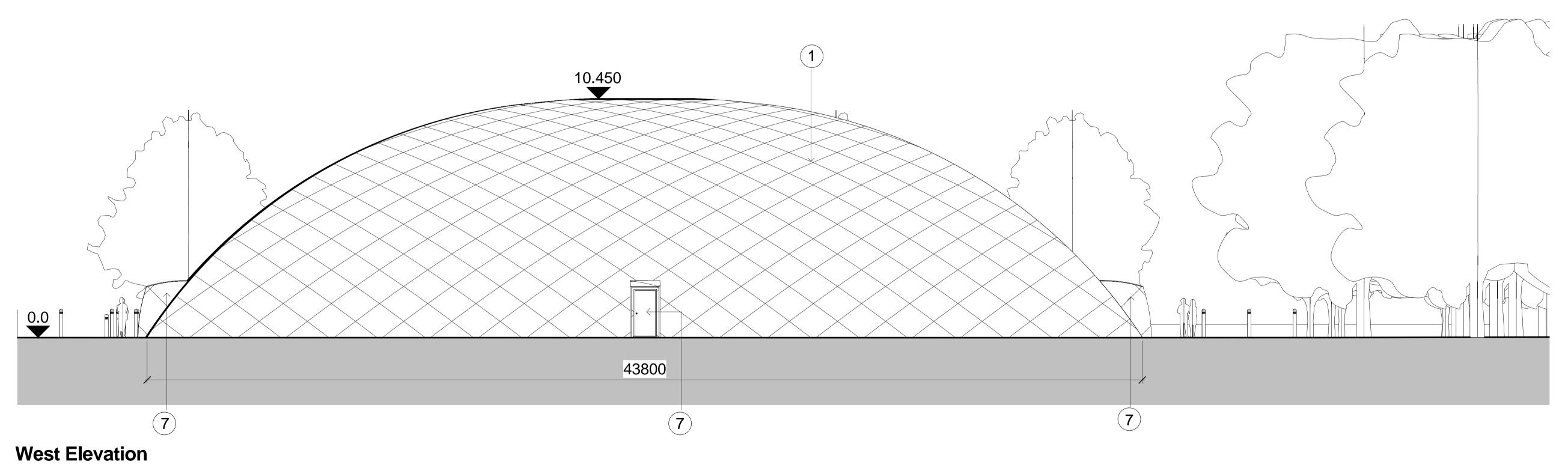


## East Elevation

1:100



1:100

Reproduced from the Ordnance Survey Map with the permission of the Controller of HMSO. Crown Copyright Reserved. Licence No. 100019279.

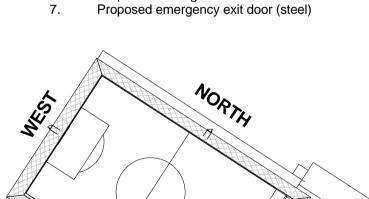
0m 2m VISUAL SCALE 1:100 @ A1

The scaling of this drawing cannot be assured Date Drn Ckd 07/10/16 ROR GB Revision A ISSUED FOR PLANNING

DRAWING TO BE READ IN CONJUNCTION WITH 26346 RG-L-04 Rev A GA Plan LANDSCAPE MASTERPLAN All plant shown within the proposed compound is illustrative only and subject to engineers design.

CableDome based on information provided by manufacturer

- PVC Membrane with steel cable over dome Proposed plant compound behind corrugated 2.
- metal enclosure 3.
- Proposed Equipment store; corrugated metal cladding with graphics over Proposed entrance; 'airlock' with steel inner and 4.
- outer double doors Pergola formed with steel columns and beams. Sizes shown are illustrative only and subject to Structural Engineers design. Proposed seating Proposed emergency exit door (steel) 5.
- 6.





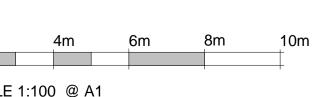
SOUTH

 $\widehat{}$ 

## Planning Project Land at Forest School Reading Football Club Drawing Title

## Proposed East/West Elevations

Date	Scale	Drawn by	Check by
20/09/16	As indicated @ A1	ROR	MB
Project No	Drawing No		Revision
26346	A-P-P12-01		A



C:\Users\ryan.o'reilly\Documents\24309-Forest School Planning\_ryan.oreilly.rvt

Planning • Master Planning & Urban Design Architecture • Landscape Planning & Design • Project Services Environmental & Sustainability Assessment • Graphic Design

bartonwillmore.co.uk

Reading London Bristol Cambridge Cardiff Ebbsfleet Edinburgh Leeds Manchester Solihull Newcastle

This page is intentionally left blank